Second High Level Forum on Global Geospatial Information Management

Session 4: "Geospatial Information and Sustainable Development (Rio+20)"

Qatar National Convention Centre Doha, 6th February 2013

Professor Jacqueline McGlade European Environment Agency

Our World Is Changing Rapidly

There is a need for timely, fit-for-purpose information on the state of the environment

Economic Uncertainty **Climate Change** Population banization and Land Use Human Health **Political and Social Conflict** Security . Loss of Technology Advancements Biodiversity **Poverty & Inequality** Energy Globalization Water Security Natural Resources We Need Collective Intelligence and Understanding

Assessments and networks Heads of EPAs & ENCA European Citizen Science Network Eyge on Earth

Networks of Environment, Information Technology and Space Professionals
People

Organizations

Disciplines

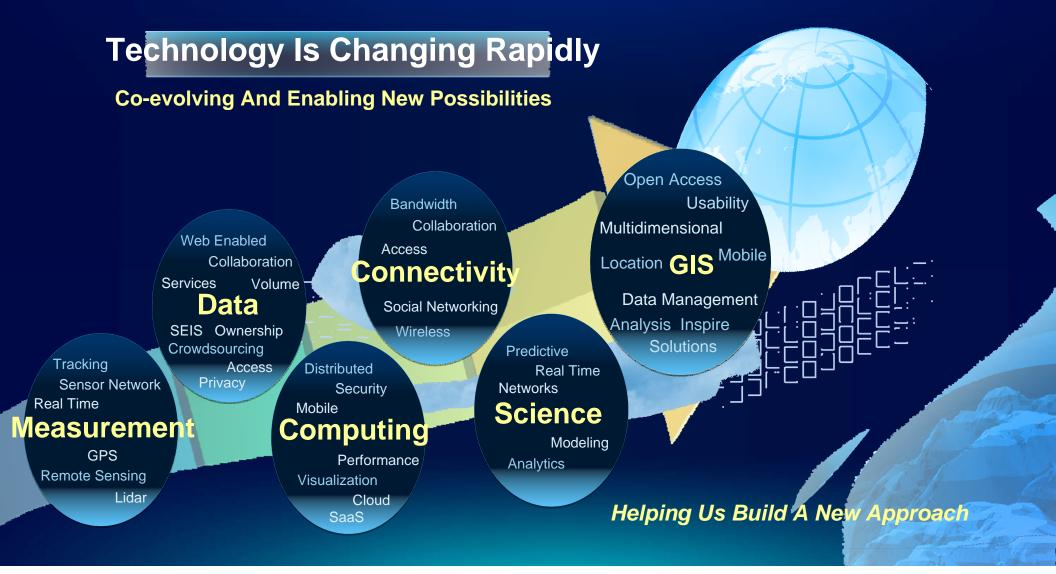
Cultures

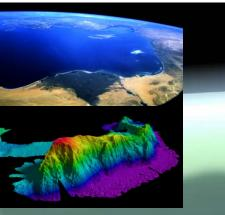
Backgrounds

Interests

Data and information is key to a better understanding








Copernicus - The European Earth Observation Programme



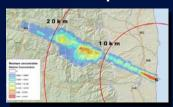
Responding to Natural Disasters

Fires



Simulation

Radiation Exposure



Situational Awareness

Forecasting Earthquakes, Storms & Tsunami



Flooding



Damage Assessment

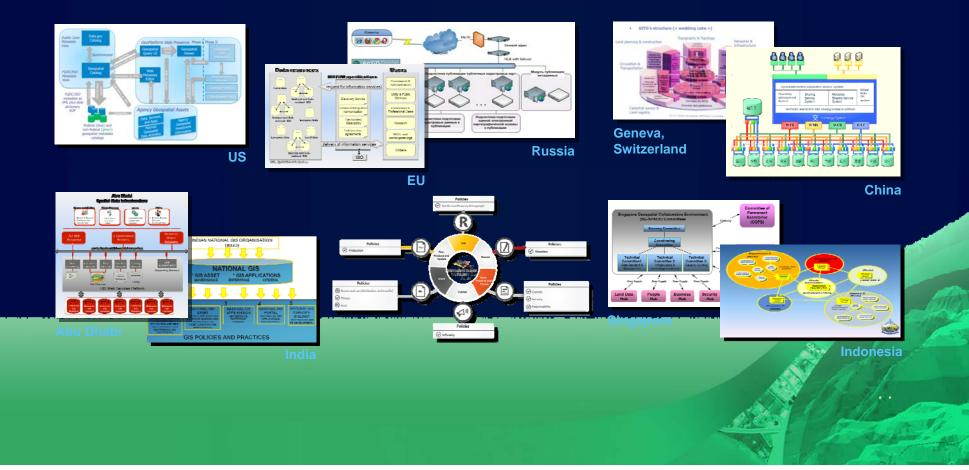




Rapid Adoption of Common Platforms and Standards



Global geospatial infrastructure - UN



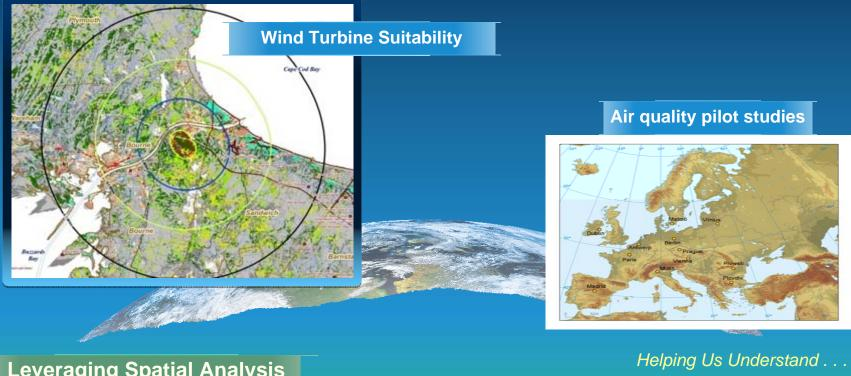


SEIS will help streamline & coordinate our work

Integrating Activities Across Organizations



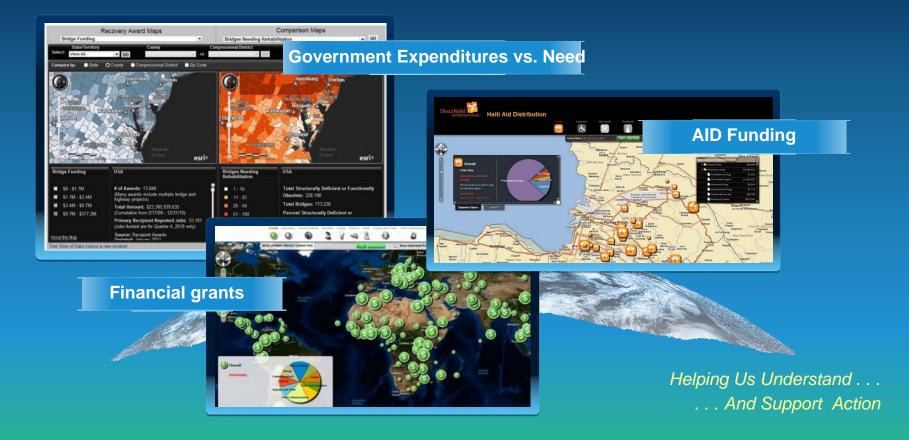
Good Information Services Support Decision Making

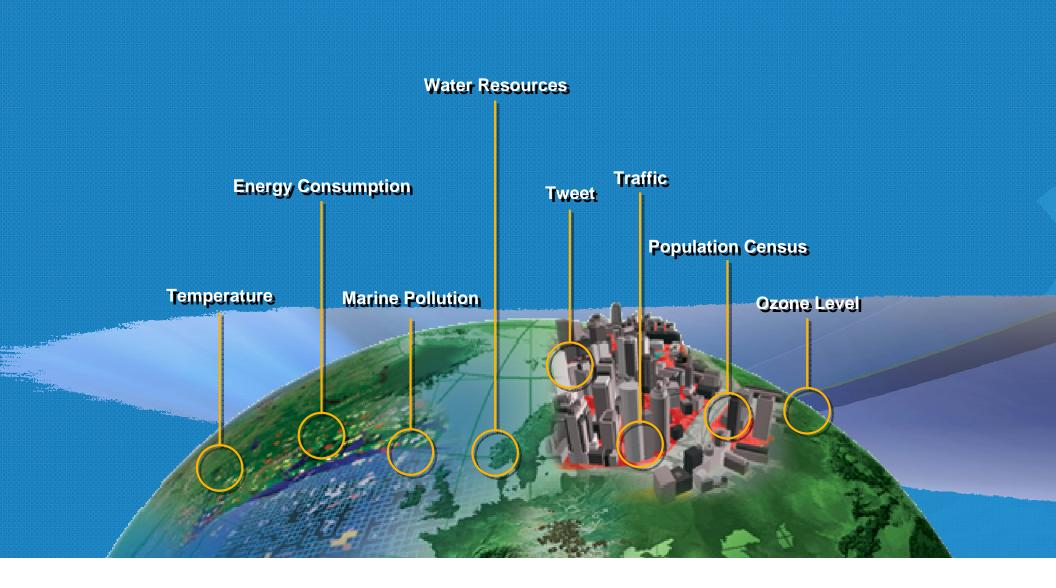


... And Support Action

Leveraging Spatial Analysis

Good Information Products Show Status – Situation Awareness







Thank you

Prof. Jacqueline McGlade Executive Director, EEA